

Digital Epidemiology: Challenges in Data Collection in Developing African Countries

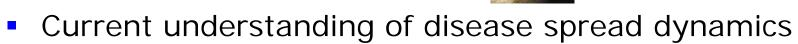
Eiko Yoneki eiko.yoneki@cl.cam.ac.uk http://www.cl.cam.ac.uk/~ey204

Systems Research Group University of Cambridge Computer Laboratory



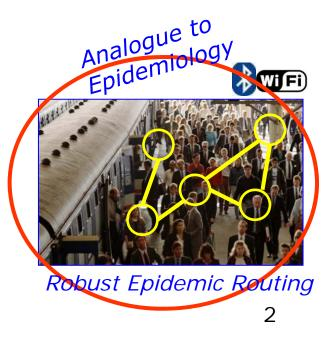
Spread of Infectious Diseases

Thread to public health: e.g.,



- Epidemiology: small scale empirical work
- Real-world networks are far more complex
 - Advantage of real world data
 - Emergence of wireless technology for proximity data
 - Post-facto analysis and modelling yield insight into human interactions

Modelling realistic infectious disease spread/prediction




SARS, AIDS, Ebola



Electronic Proximity Sensing

- Sensors
 - Bluetooth Intel iMote
 - Zigbee
- RFID Tags



UHF Tag Alien ALN-9640 - "Squiggle®" Inlay

- OpenBeacon active RFID Tag
- Mobile Phones
 - FluPhone Application
 - GPS, Google latitude
- GPS Logger
- Online Social Networks
 - Twitter, Facebook, Foursquare...









FluPhone Project

NIVERSITY OF

LIVERPOOL

- Understanding behavioural r disease outbreaks
- Proximity data collection usir general public in Cambridge

https://www.fluphone



Main page Information Help Contact us

FluPhone Study

This is the home page for the FluPhone study. A study to measure social encounters made be their mobile phones, to better understand how infectious diseases, like 'flu, can spread between

This study will record how often different people (who may not know each other) come close to part of their everyday lives. To do this, we will ask volunteers to install a small piece of software on their mobile phones and to carry their phones with them during their normal day-to-day activ will look for other nearby phones periodically using Bluetooth, record this information and send research team via the cellular phone data service. This information will give us a much better ur often people congregate into small groups or crowds, such as when commuting or through wor activities. Also, by knowing which phones come close to one another, we will be able to work o people actually are, and how fast diseases could spread within communities. We are also aski inform us of any influenza-like symptoms they may experience during the study period, so that

NEWS CAMBRIDGESHIRE England N. Inland | Scotland | Wales | Business | Pol 236 < Share 🕴 🖻 🖾 🖨 4 May 2011 Las Lupdaled al 17:49 FluPhone app 'helps track spread of infectious diseases' A mobile phone application could help monitor the way interctions diseases such as the are spread The FluPhone app was developed by researchers at the University of Cambridge Computer Laboratory. Volunieers' phones tilled with the app "lalk" to each other, recording how many people each The FluPhone app tracks volunteer infected. "infected subject" meets during an imaginary subjects' using Blue looth lechnology epidemic. The university is one of seven institutions working on the study to Related Storles reduce the impact of epidemics . Web surveillance The FluPhone applices Bluelooth lechnology to anonymously record map o global di sea se interaction between volunteers involved in the study. trend c When mobile phones come into close proximity, that facilis recorded and data is sent automatically to the research learn 'Valuable insight' Professor Jon Crowcroff and Dr Elko Yoneki, co-principal investigators of the study, said they believed the collected data could be used to simulale social interaction during a real epidemic or pandemic. A Intermonth FluPhone pilots kidy, using a basic version of the app. was conducted in Cambridge in 2010. Dr Yoneki said: "The data was a valuable insight into how human communities are formed, how much time people spend loge her, and how fequenity hey meet "Such data show complexine twork-like situatures, which is very useful for understanding the spread of disease / Prof Crowcroff explained epidemiologis is iradi ilonaliy moni lor how a dise ase spreads br asking patients to keep diaries of heir movements and social contacts. "That's very heavy-going and people often forge to do 11, or forget who they've mel," he said . The FluPhone app was the explained, a more reliable way to record contact between Moniforing behaviour during a simulated "mectous sublects". epidemic could help prevent the disease spre ading "Provided we have people's permission, we can upload the data, and medical researchers can see who mell whom within the set of volunteers , without there being any missing encounters

News Root Weather



FluPhone

Ÿadl © ₪ FluPhone
Flu
If you don't feel well please select the "Report" option, and tell us your symptoms.
Your Bluetooth encounters: 91 today 42 yesterday
Leave this app running to collect data for www.fluphone.org
Hide Menu

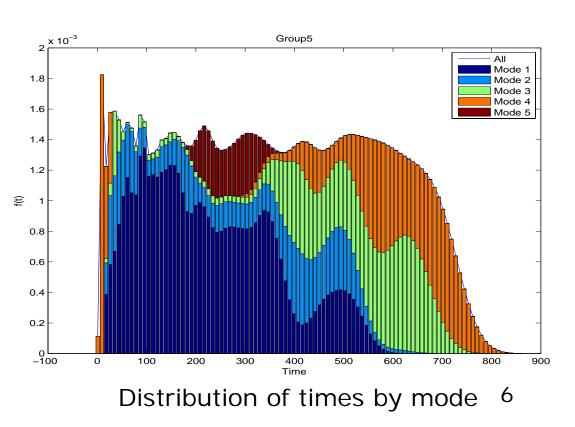
- Scan Bluetooth devices every 2 minutes
- Ask symptoms





Analyse Network Structure and Model

- Network structure of social systems to model dynamics
- Parameterise with interaction patterns, modularity, and details of time-dependent activity
 - Modularity
 - Centrality
 - Community
 - Interaction patterns
 - ..



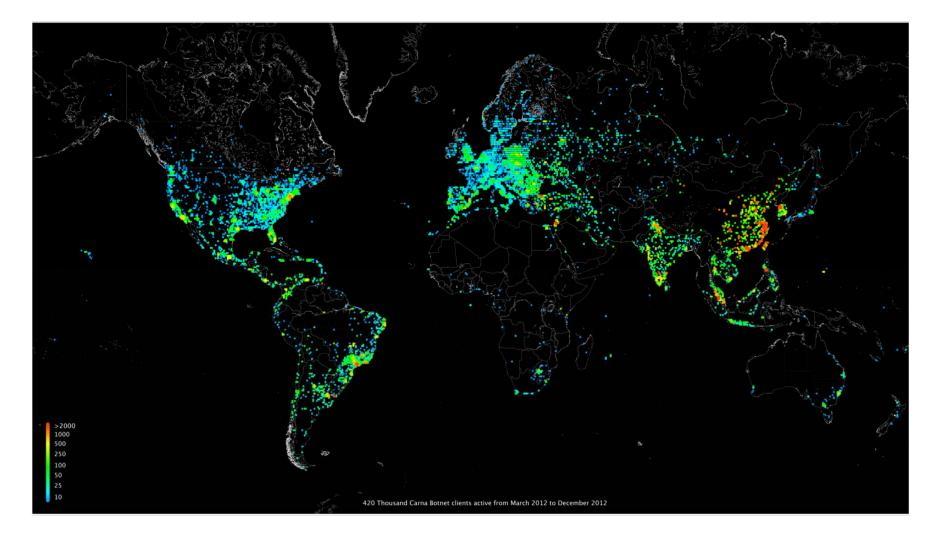


Desirable Epidemiology Study Plan

- University of Cambridge Nurseries
 - Schools Together with RasPi School Tutorials
- Data Collection in Developing Countries
 - Possible study in Africa
 - Measles, tuberculosis, meningococcal, respiratory syncytial virus and influenza
 - Support various proximity sensing techniques
 - Collect medical symptoms
 - Capture surrounding context (e.g. temperature, light, humidity, GPS-location)
 - Combine diary and interview Survey
 - Need to be repeated data collection
- Input for effective vaccination strategies within limited budget in developing countries

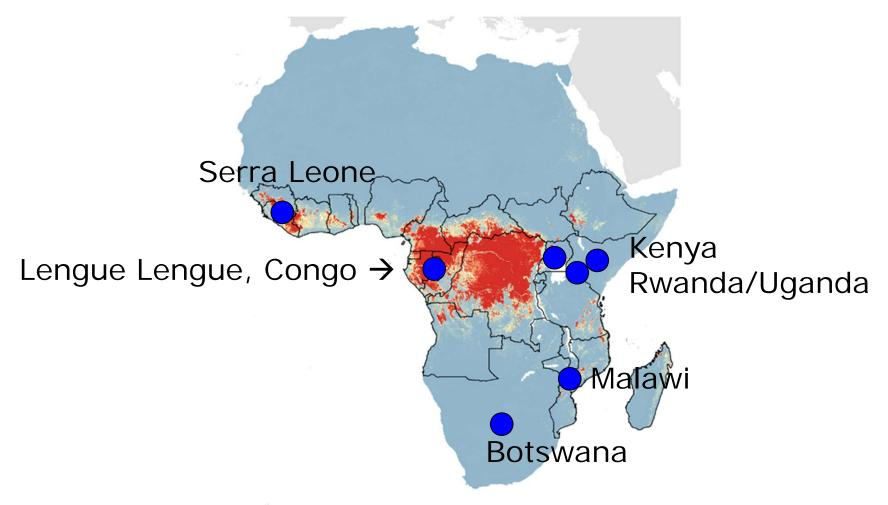


Internet Map in the World – Africa?





In Africa, Several Planning but ...





Lengue Lengue, Congo

- Western researcher trusted by people in village for village relations and logistics
 - Collaborates with both a tour operator, Wilderness Safaris, and the park management authority, Africa Parks Network
 - Student assistant (technical stuff), who is originally from this village – studied wildlife epidemiology in France
- Interested in developing research as tourism project

Lengue Lengue, Congo \rightarrow

Kenya Rwanda/Uganda

Malaw

Botswana



Lengue Lengue, Congo

- Village of about 100 people with no power
- Access to cell phone network from town of ~2000 200km away (only voice and text)
- Houses: some wood houses with corrugated roofs and some traditional wattle and daub houses with raffia roofs

Kenya Lengue Lengue, Congo → Rwanda/Uganda Malawi Botswana



Sensing Platform in Remote Region

- Build a platform for sensing and collecting data in developing countries
 - e.g. OpenBeacon Active RFID tags based contact network data collection
 - Build a standalone network for data collection and communication using Raspberry Pi → RasPiNET
 - Inexpensive network setting
 - Support streaming model
- Education of Raspberry Pi or something technology related...



Tourism Support

- Develop Research Project as a Tourism Support
 - Messaging service within Village + to/from home country
 - Visualisation of experiments
 - Use of directional antenna for P2P WiFi or Bluetooth in the village that can demonstrate messaging service or chat between the different locations within the village without Internet access plus satellite based connection to home
 - Bulk messages gathered by RasPiNET can be transmitted to Internet once a day if the bulk data in USB stick can be carried by the car daily base to the town where the Internet access exists (e.g. 200km away)



OpenBeacon RFID Tags

- OpenBeacon Active RFID Tags
- Bluetooth has an omnidirectional range of ~10m
- OpenBeacon active RFID tags: Range ~1.5m and only detect other tags are in front of them
- Low Cost ~=10GBP
- Face-to-Face detection
- Temporal resolution 5-20 seconds
- On-board storage (up to ~4 logs)
- Batter duration ~2-3 weeks



An OpenBeacon RFID tag



OpenBeacon Ethernet EasyReader



Raspberry Pi based Reader

- OpenBeacon Ethernet Readers need Ethernet connection (Cannot be deployed outside)
 - → Using USB based reader with Raspberry Pi
- USB reader + Raspberry Pi
 - Raspberry Pi (700MHz ARM11 CPU, 512MB RAM, 2 USB ports, SD card port, Ethernet port)
 - WiFi connectivity
 - Mobility (w/ battery pack)
 - Work without a server SD card storage




OpenBeacon USB Reader



TP-Link TL-WN723N Wifi Dongle



Raspberry Pi OpenBeacon Reader

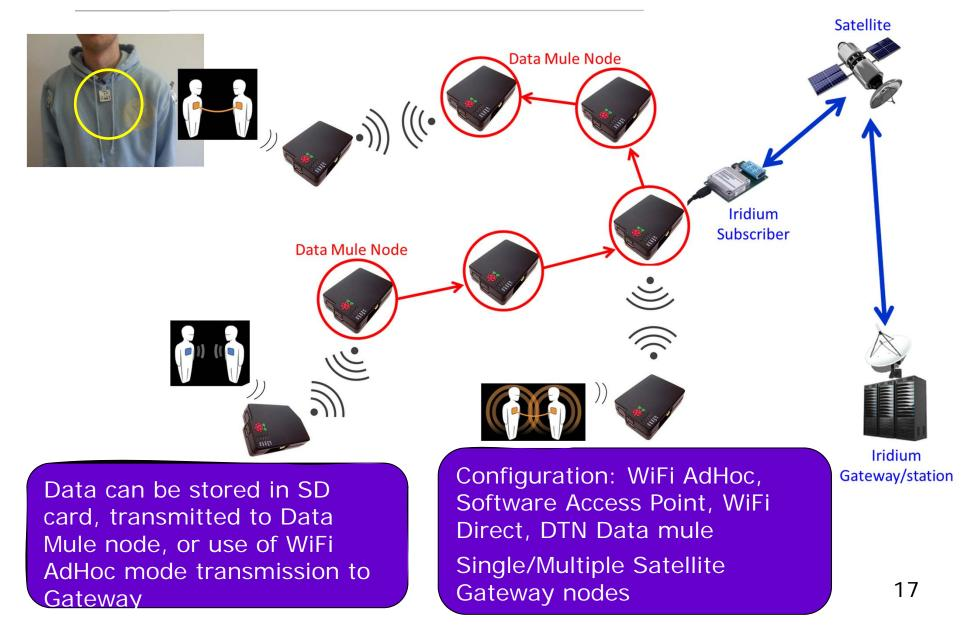


1. Raspberry Pi

- 3. Battery Pack (7000mAh)
- 2. OpenBeacon USB reader 4. WiFi dongle 5. SD Card 6. LED



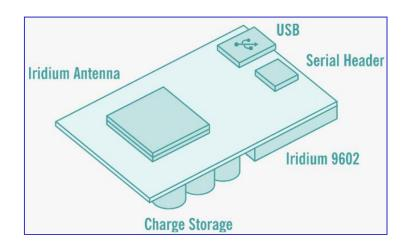
Raspberry Pi based Sensing Platform





Satellite Communication

- Satellite module integration in Raspberry Pi
 - RockBLOCK Satellite Module (~=£120)
 - Uses Iridium Satellite Network: Short Burst Data(SBD)
 - Iridium SBD session roughly every 10 seconds
 - To email address, or own web service (i.e. HTTP POST)
 - pay-as-you-go 34 bytes per message (Hex encoded)
 - 50 credits 12p/message
 - 20000 Credits 4p/message

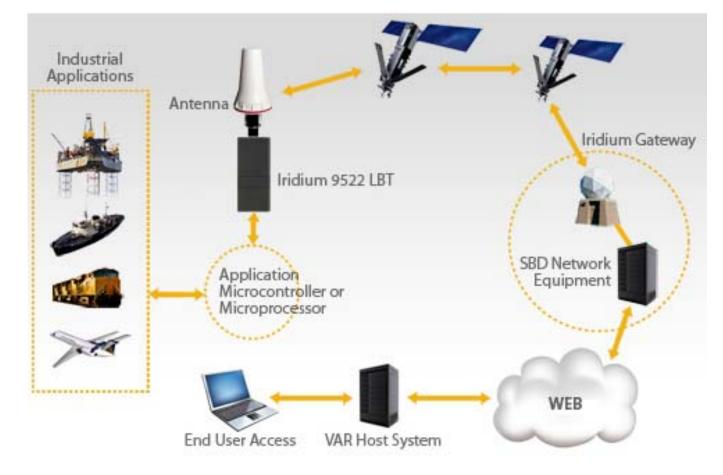






RasPiNET with Satellite Communication

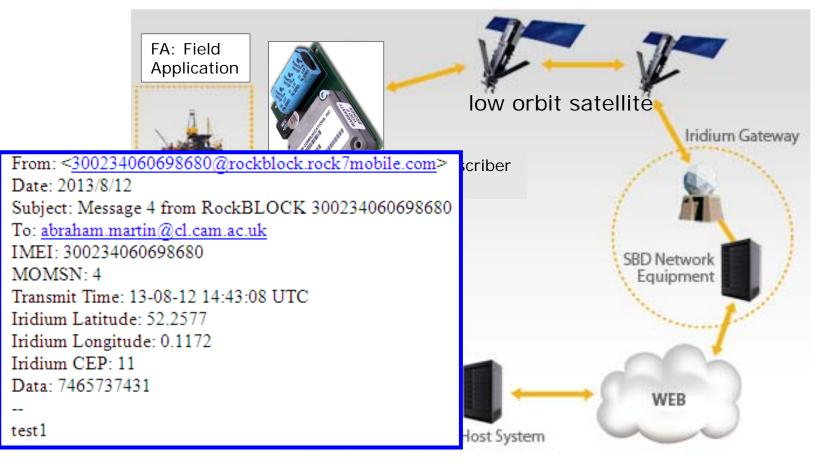
- Satellite module is integrated
- Useful in developing country





Iridium SBD

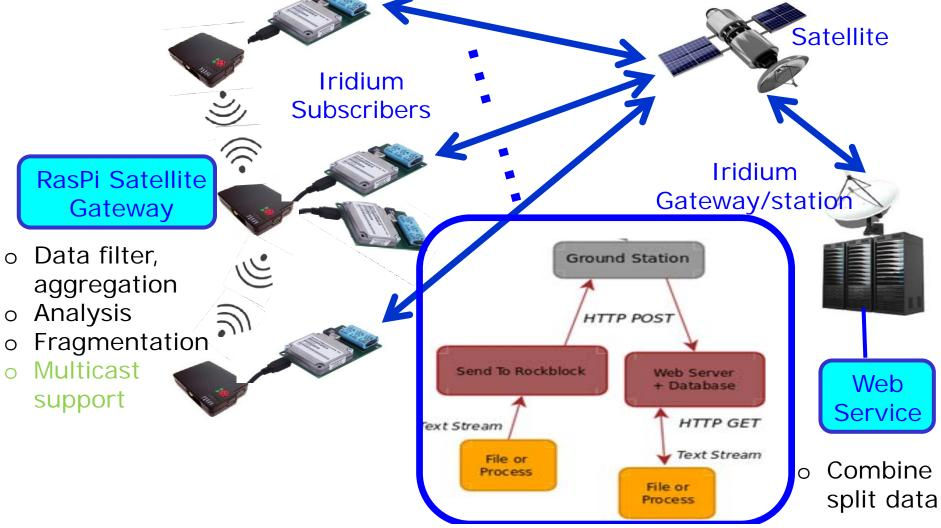
- Interface between FA and ISU is a serial connection with extended proprietary AT commands
- Interface is used to load/retrieve messages





RasPi Satellite Gateway

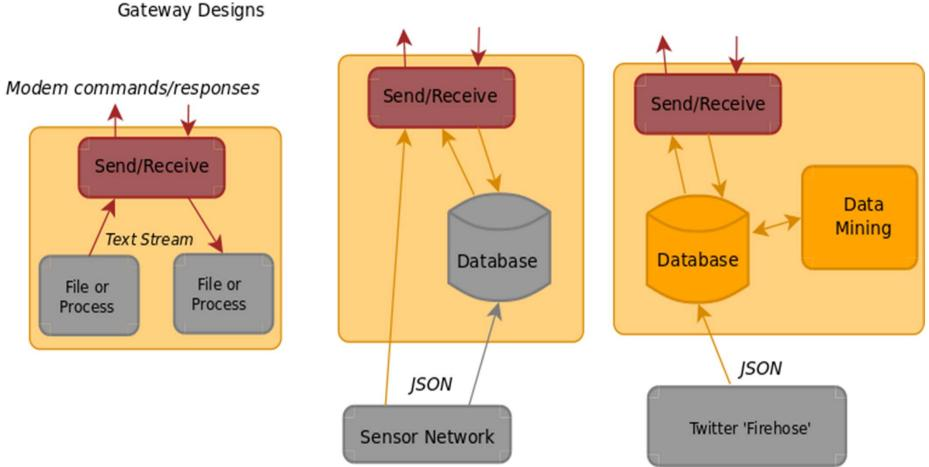
- Build stream processing paradigm
- RasPi data analytics platform





Extension to JSON Interface

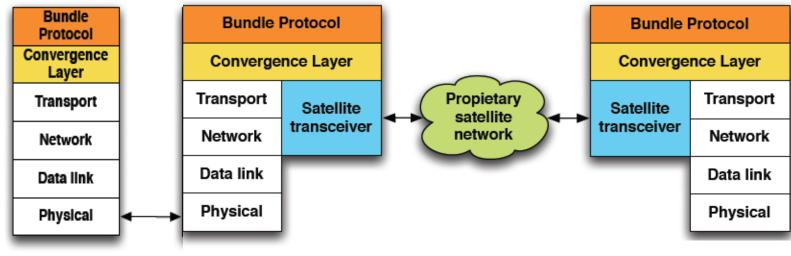
Text and JSON (converted from RFID/Twitter..)



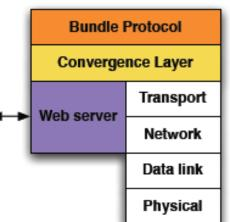


Communication Protocol

 Protocol for communication between devices with satellite transceiver



- Rockblock provides
 Web Service Interface
- also Email Interface





Data Compression

- Message to Iridium network < 340 bytes</p>
- Received message < 270 bytes every 10 seconds</p>
- Currently DTN2 also ION
- Additional compression and fragmentation protocols are needed that are not included in the default stack of communication
- Raspberry Pi has ability of data processing
 - Cluster of Raspberry Pis for MapReduce
 - Data analysis within Raspberry Pi



Pilot Study in Computer Laboratory

- 15 RasPi OpenBeacon Readers around Computer Laboratory
- 30 participants (4 groups)
- 3 days of data collection



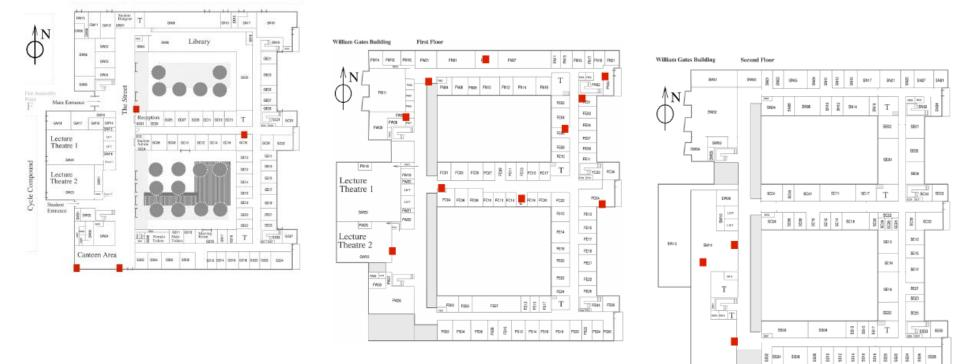


A participant wearing three RFID tags



Setting RasPiNET on 3 Floors

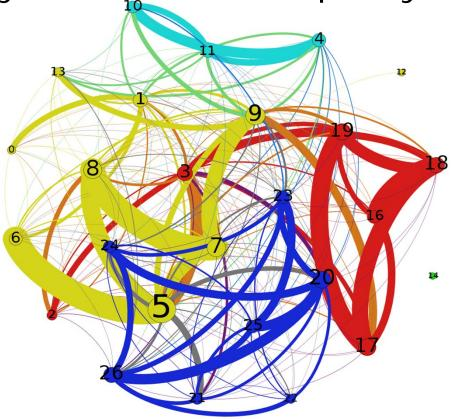
- Use of Data Mule approach for Data Collection
- Satellite Communication for sending statistics and changing sensing rate





Post Data Analysis on Pilot Study

- Community Detection (4 groups and bridging nodes can be identified)
- No in-depth traffic analysis or network capacity evaluation yet
- One simulator based Simulator (w and w/o satellite connectivity)





Let's make Data Collection in Africa happen!

RasPiNET: Decentralised Network for Data Collection and Communication with Raspberry Pi

- Ready to Deploy Inexpensive Decentralised DTN Networks
- Remote Sensing and Data Collection Platform
- Standalone Distributed Computing Platform
- Different board (e.g. ARM) → VM

```
eiko.yoneki@cl.cam.ac.uk
http://www.cl.cam.ac.uk/~ey204
```

